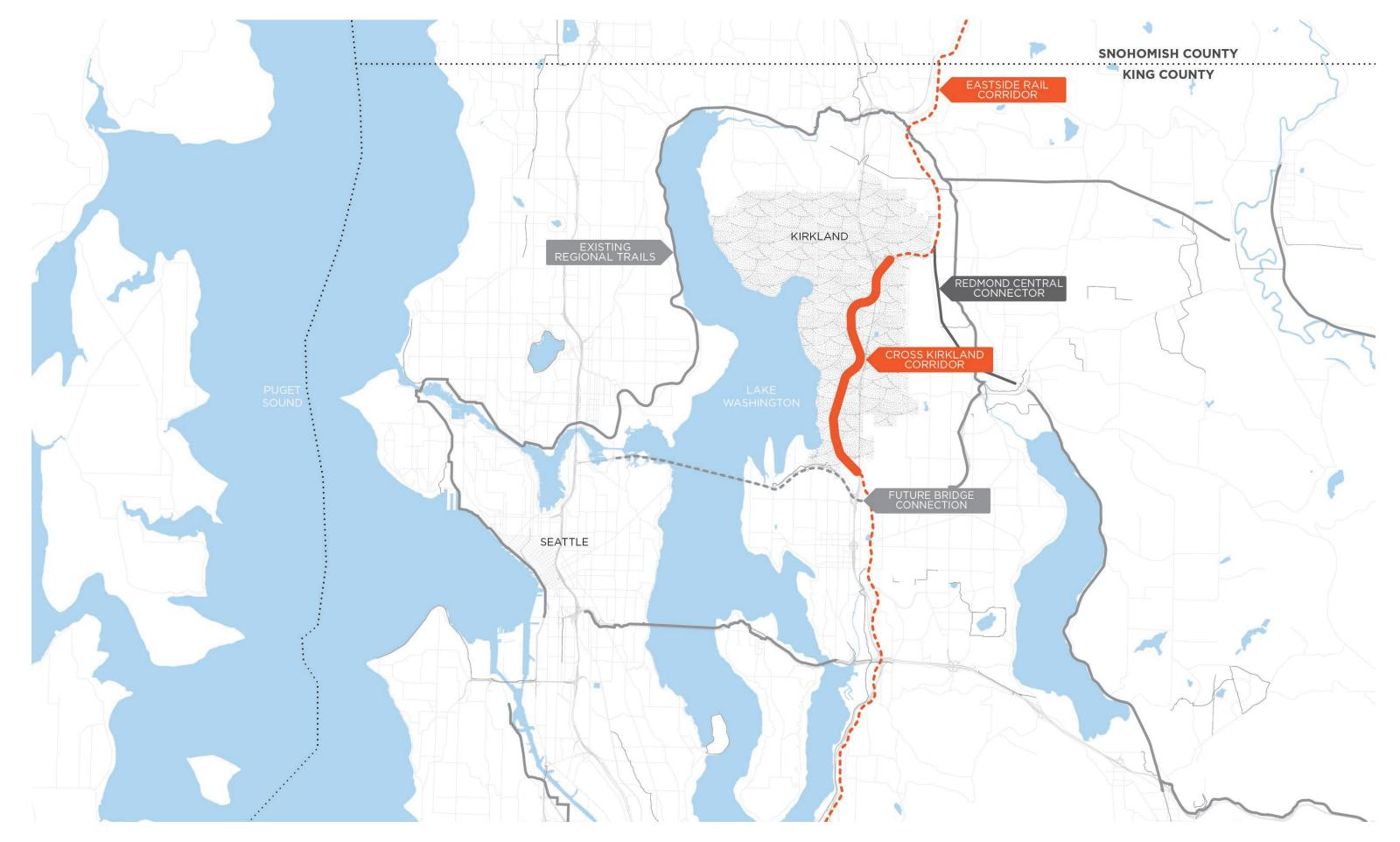


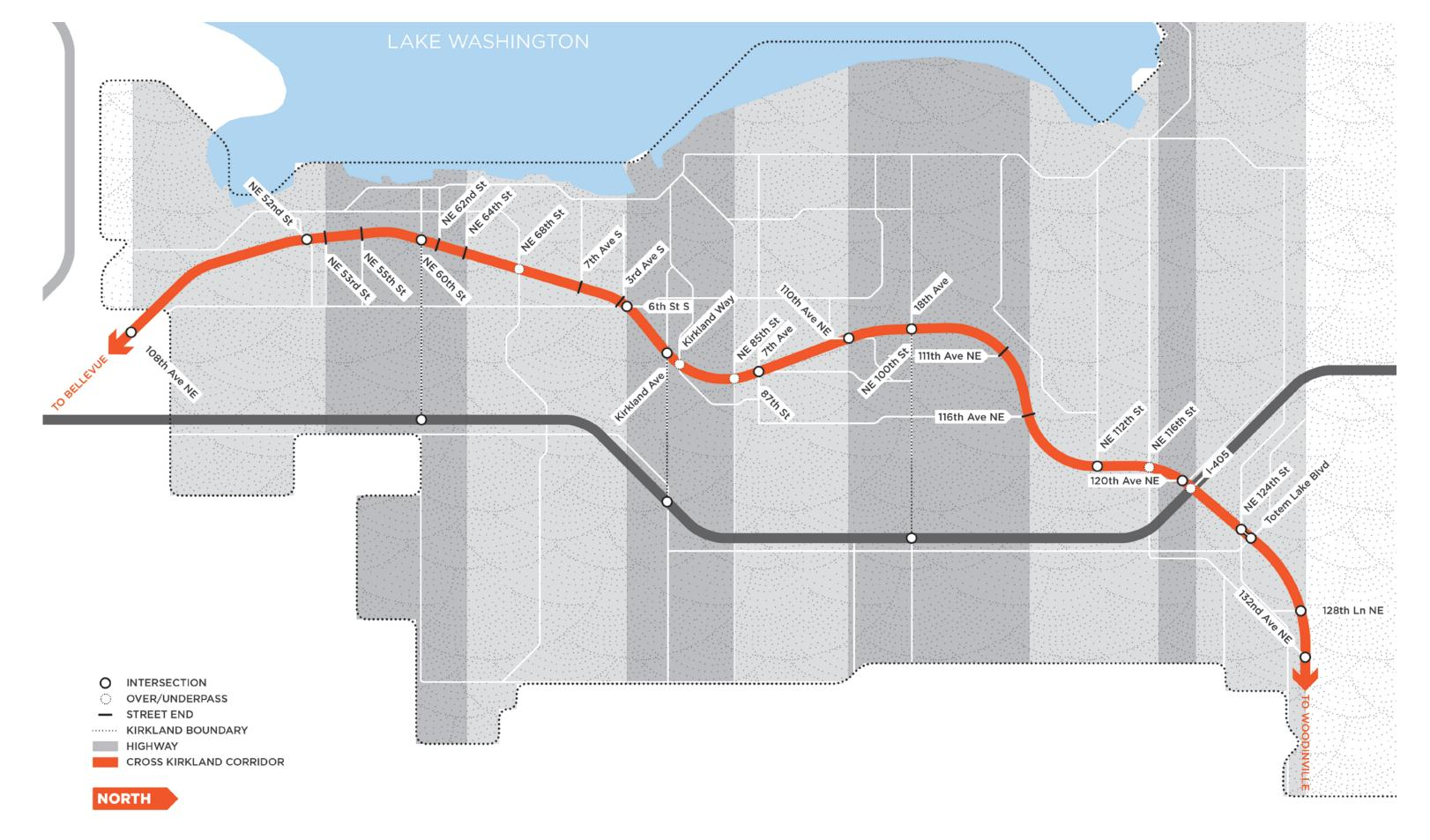
A NEW CIVIC INFRASTRUCTURE

The Cross Kirkland Corridor Master Plan transforms a defunct rail line into a world-class amenity, forging a connection through the heart of an evolving region with a series of public places directly reflecting the community.



REGIONAL CONNECTIONS

Representing 5.8 miles of the greater, 43-mile Eastside Rail Corridor, the CKC delivers the critical first link in connecting Eastside communities with alternate transit options and recreation opportunities.



CROSSING KIRKLAND

Nearly six miles long, the proposed CKC traverses the heart of Kirkland, Washington, and stitches together diverse neighborhoods and landscape conditions with sensitive interventions that are rooted in place.



PROCESS + COMMUNITY

The plan balances expertise in analyzing technical issues (site ecologies, utilities, transportation and safety issues) and engaging communities in understanding priorities, stories, observations, history and character resulting in a master plan that is both technically and culturally rooted.

HYDROLOGY



VEGETATION + VIEWS



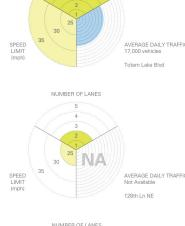
INTERSECTION STUDIES











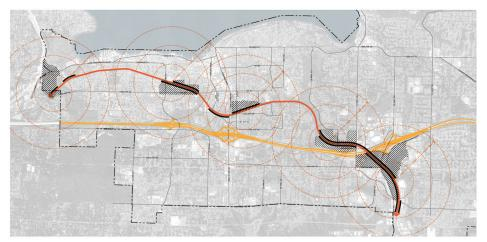
NUMBER OF LANES

VERAGE DAILY TRAF 0,000 vehicles NE 124th St





OPPORTUNITY ZONES



KEY ANALYSIS + GOALS

Intensive analysis built a thorough understanding of the physical and regulatory conditions of the site while project goals formalized both research and public involvement to provide metrics for all proposed interventions.

RESULTANT GOALS

01: CONNECT KIRKLAND



02: SHAPE A PLACE UNIQUE TO KIRKLAND

15.000 vehi





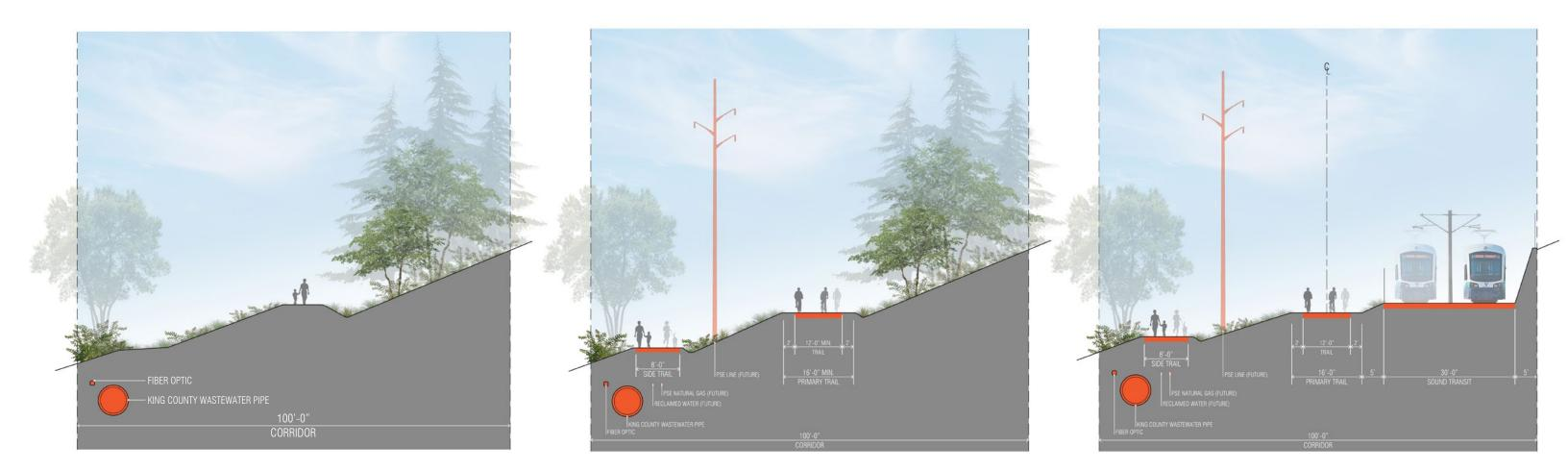
URBAN FORM CONNECTIONS

CULTURAL CONNECTIONS

03: FOSTER A GREENER KIRKLAND

04: ACTIVATE KIRKLAND AND EVOLVE WITH TIME





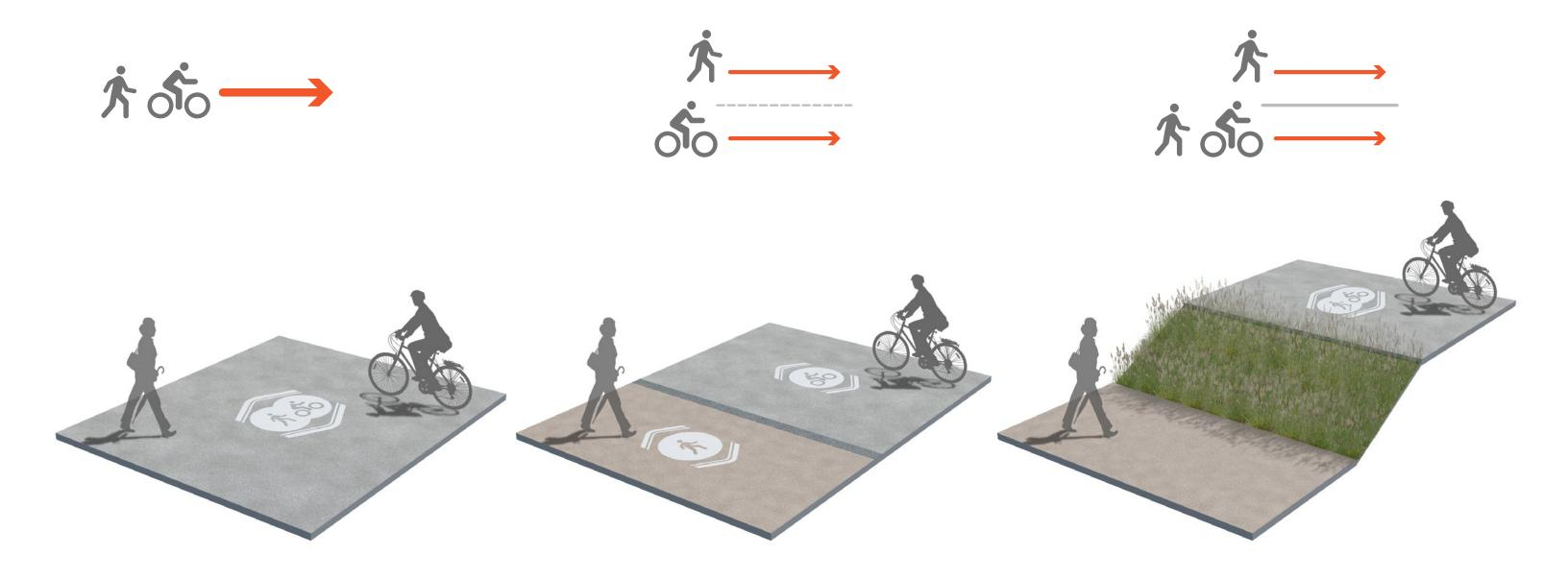
INTERIM TRAIL

NEAR TERM

CLEAR VISION + FLEXIBLE FUTURES

The vision of the CKC takes the long view. Design interventions are presented as phased components that provide clear, near-term direction but allow for future contingencies such as utility integration and the accommodation of high-capacity transit.

LONG TERM WITH TRANSIT



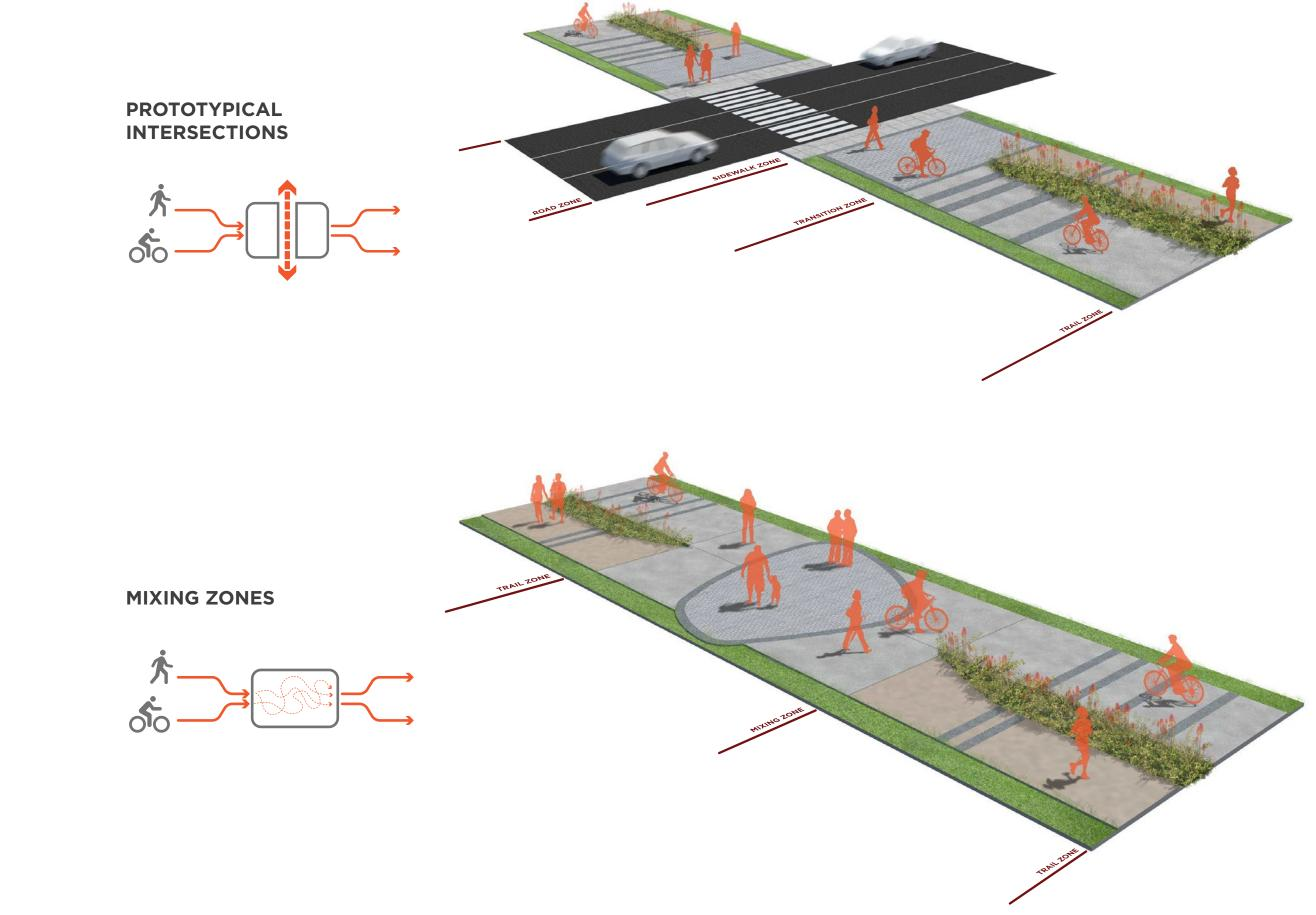
PRIMARY TRAIL

THE TRAIL EVOLVES: DIVIDED TRAIL

FUNCTIONAL KIT OF PARTS

Varied trail profiles offer circulation options throughout CKC Character Zones and the flexibility for phased development as traffic volumes increase.

SIDE TRAIL + UTILIZING GRADE



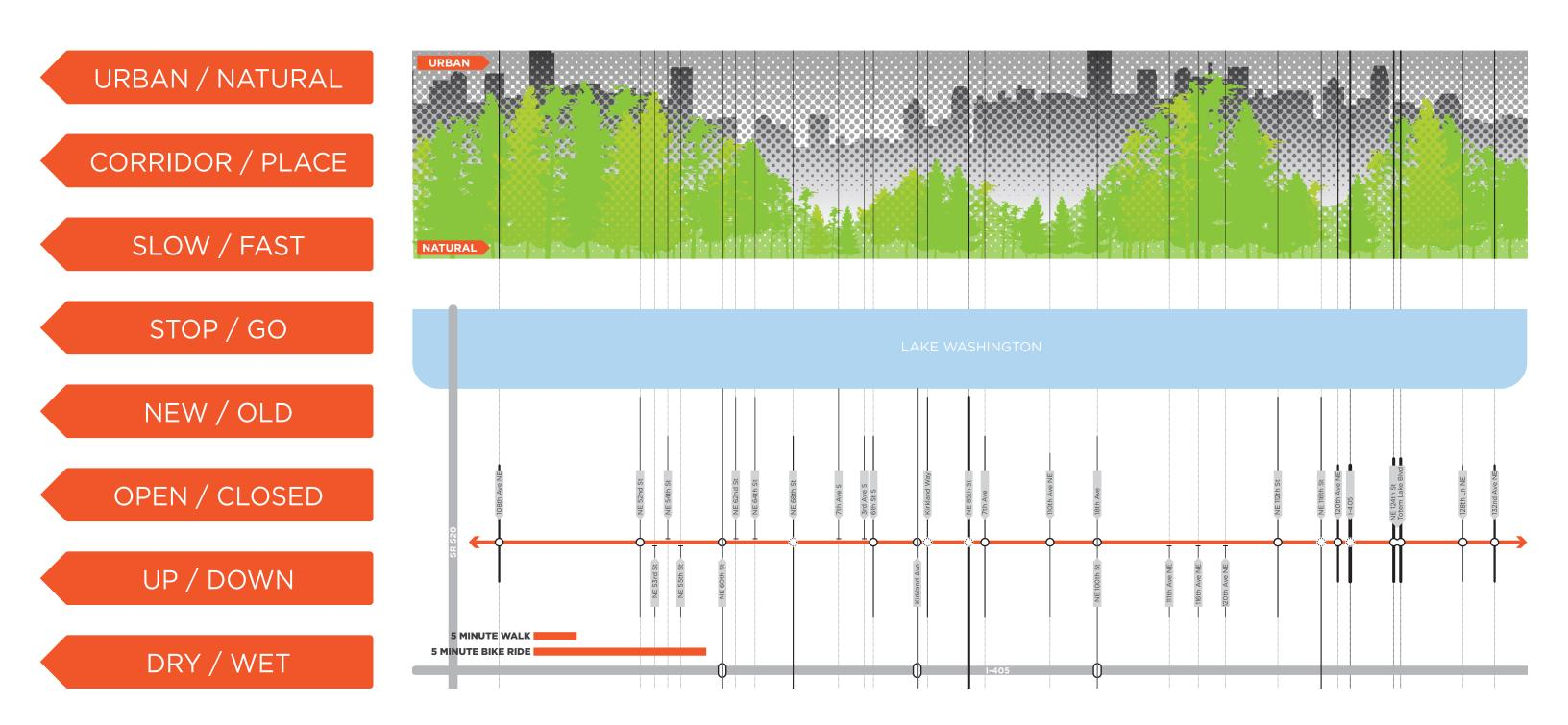
FUNCTIONAL KIT OF PARTS

Strategic, consistent use of design elements intuitively alerts, slows, and focuses the attention of cyclists and pedestrians at all points of potential conflict, from vehicular crossings to trail mixing zones.



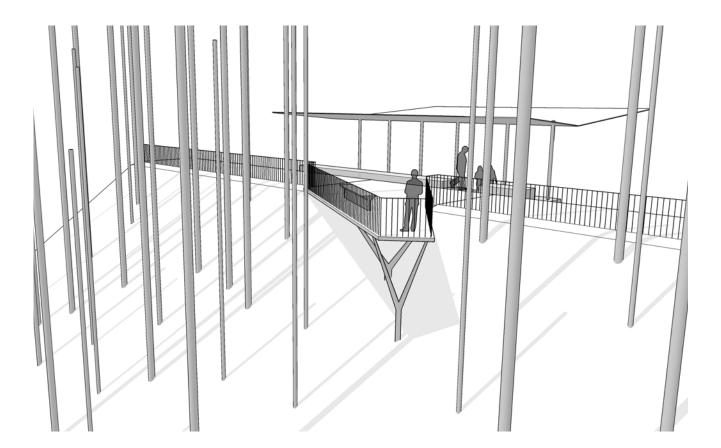
CHARACTER ZONES

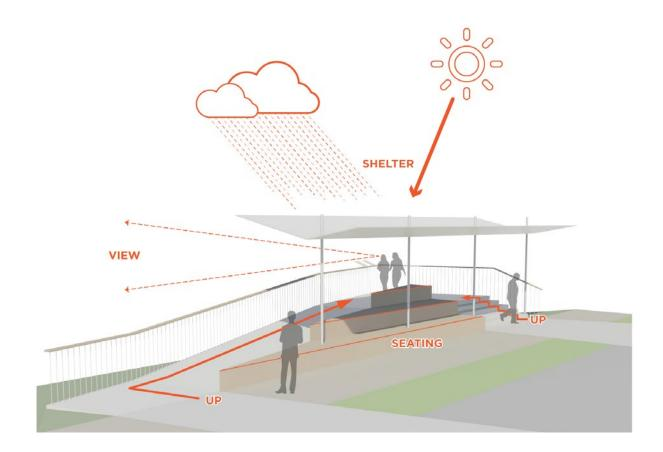
The plan identifies eight character zones associated with neighborhoods, environmental conditions and cultural influences. Each zone's unique assets are leveraged, developing a unified experience while remaining deferential to the rich, diverse qualities of the neighborhoods the CKC traverses.



DESIGN STRATEGY

Corridor rhythm: An overarching design strategy recognizes the ever-present yet fluctuating influences of urban and natural conditions, strengthening them through the character and detailing of amenities as a contrast to the typically expected aesthetic to create surprise.



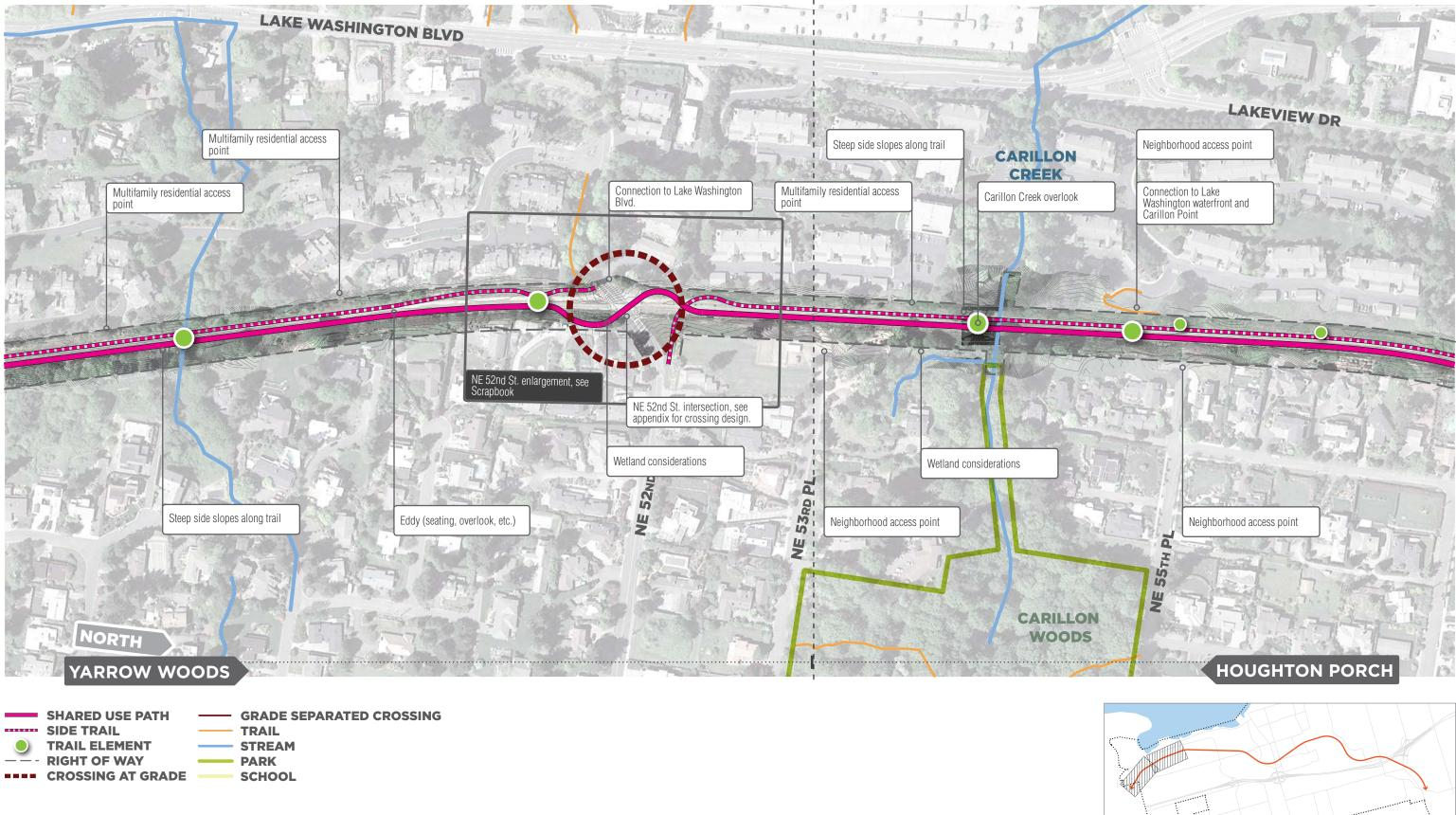






EXPERIENTIAL ELEMENTS

A series of recurring elements enhance the corridor as a destination within the city. They include event spaces to foster gathering, eddies for places of pause, art, furnishings, programmed activities, historic interpretation, and surface water enhancements.



SHARED USE PATH	 GRADE SEPARATED CROSSING
 SIDE TRAIL	 TRAIL
TRAIL ELEMENT	 STREAM
 RIGHT OF WAY	 PARK
 CROSSING AT GRADE	SCHOOL

SITE-SPECIFIC LAYOUT

High-level planning documents for the full 5.8-mile corridor identify recommendations for functionality, layout, and experiential elements to carefully integrate with the unique physical characteristics (topography, ecological resources, and access points) of the CKC.



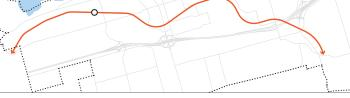
CHARACTER ZONE SCRAPBOOK

Yarrow Woods: Providing detailed inspiration for opportunities and design influences by focusing on a small part of each character zone; illustrative graphics and inspired narratives convey the richness of the design.



CHARACTER ZONE SCRAPBOOK

Convergence Zone: In an urban zone, the scrapbook captures an adjacent community park as a significant recreation "event" on the trail, and a future "activated edge" of development providing a connection to the adjacent business district.




Cross Kirkland Corridor- page14



CHARACTER ZONE SCRAPBOOK

Highland Pass: In a naturalistic zone, the scrapbook illustrates a light touch, weaving side paths through existing groves of trees, a boardwalk next to an enhanced wetland, and a trail connection to an adjacent school and park.



REALIZING THE VISION

Enabled by the master plan's rich detail, including phasing strategies, project costs, constructability analyses, and urban design guidelines, the city implemented an interim trail to claim the corridor as it evolves into a treasured civic amenity.

